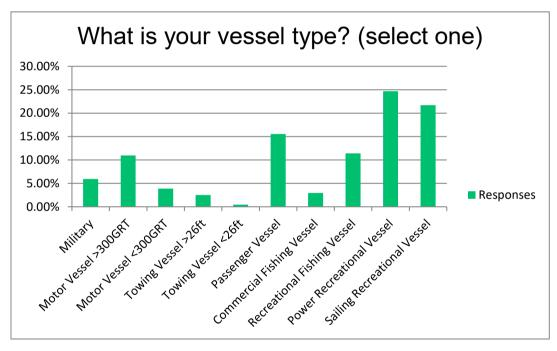
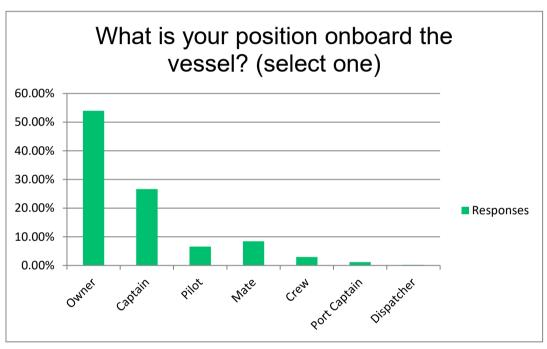
Pacific Seacoast Waterway User Feedback Survey What is your vessel type? (select one)

Answer Choices	Responses	
Military	5.94%	26
Motor Vessel >300GRT	10.96%	48
Motor Vessel <300GRT	3.88%	17
Towing Vessel >26ft	2.51%	11
Towing Vessel <26ft	0.46%	2
Passenger Vessel	15.53%	68
Commercial Fishing Vessel	2.97%	13
Recreational Fishing Vessel	11.42%	50
Power Recreational Vessel	24.66%	108
Sailing Recreational Vessel	21.69%	95
	Answered	438
	Skipped	2



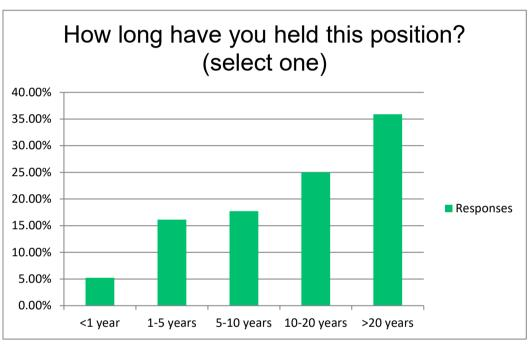
Pacific Seacoast Waterway User Feedback Survey What is your position onboard the vessel? (select one)

Responses	
53.99%	237
26.65%	117
6.61%	29
8.43%	37
2.96%	13
1.14%	5
0.23%	1
Answered	439
Skipped	1
	53.99% 26.65% 6.61% 8.43% 2.96% 1.14% 0.23% Answered



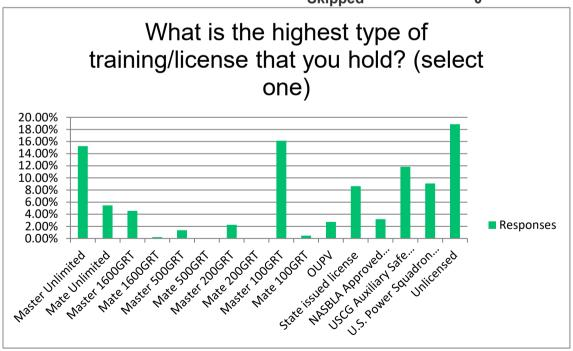
Pacific Seacoast Waterway User Feedback Survey How long have you held this position? (select one)

		-
Answer Choices	Responses	
<1 year	5.23%	23
1-5 years	16.14%	71
5-10 years	17.73%	78
10-20 years	25.00%	110
>20 years	35.91%	158
	Answered	440
	Skipped	0



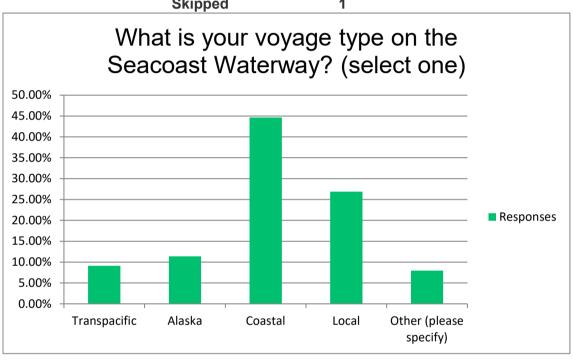
Pacific Seacoast Waterway User Feedback Survey What is the highest type of training/license that you hold? (select one)

12 38 14 52 40 83 440
38 14 52 40
38 14 52
38 14
38
12
2
71
0
10
0
6
1
20
24
67
es



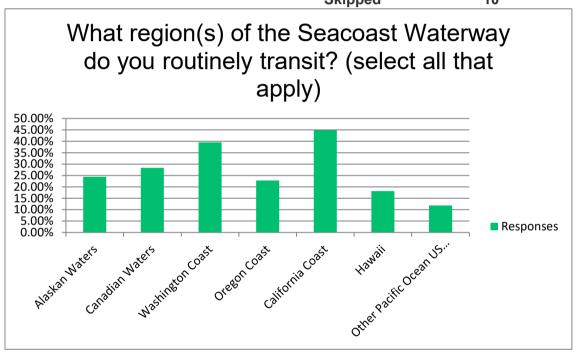
Pacific Seacoast Waterway User Feedback Survey What is your voyage type on the Seacoast Waterway? (select one)

	Skipped	1
	Answered	439
Other (please specify)	7.97%	35
Local	26.88%	118
Coastal	44.65%	196
Alaska	11.39%	50
Transpacific	9.11%	40
` Answer Choices	Responses	
Answer Choices	Responses	



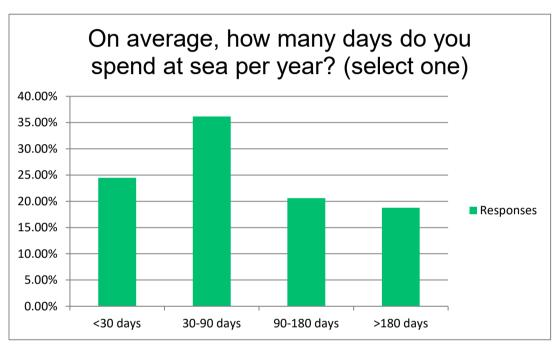
Pacific Seacoast Waterway User Feedback Survey What region(s) of the Seacoast Waterway do you routinely transit? (select all)

	Answered Skipped	430 10
Other Pacific Ocean US Territorial Waters:	11.86%	51
Hawaii	18.14%	78
California Coast	44.88%	193
Oregon Coast	22.79%	98
Washington Coast	39.53%	170
Canadian Waters	28.37%	122
Alaskan Waters	24.42%	105
Answer Choices	Responses	that apply)
,		



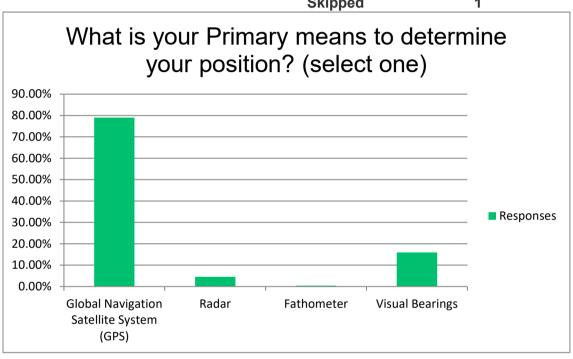
Pacific Seacoast Waterway User Feedback Survey On average, how many days do you spend at sea per year? (select one)

Answer Choices	Responses	
<30 days	24.49%	107
30-90 days	36.16%	158
90-180 days	20.59%	90
>180 days	18.76%	82
	Answered	437
	Skipped	3



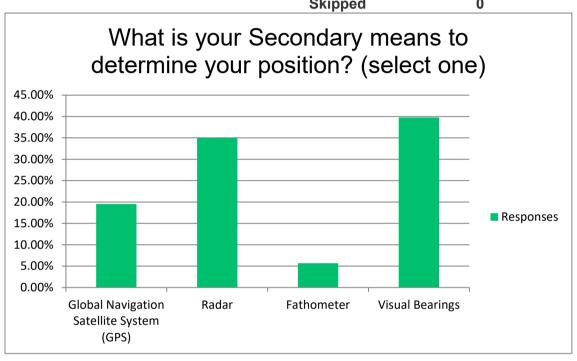
Pacific Seacoast Waterway User Feedback Survey What is your Primary means to determine your position? (select one)

	Skipped	1
	Answered	439
Visual Bearings	15.95%	70
Fathometer	0.46%	2
Radar	4.56%	20
Global Navigation Satellite System (GPS)	79.04%	347
Answer Choices	Responses	



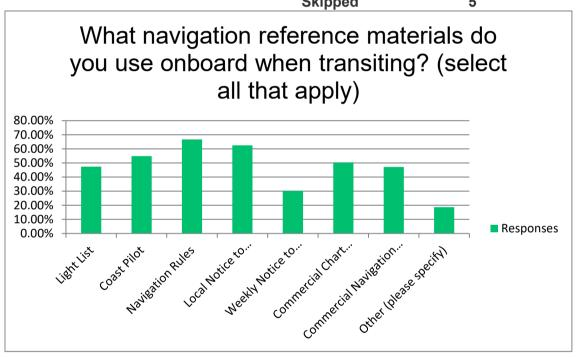
Pacific Seacoast Waterway User Feedback Survey What is your Secondary means to determine your position? (select one)

Answer Choices	Responses	S
Global Navigation Satellite System (GPS)	19.55%	86
Radar	35.00%	154
Fathometer	5.68%	25
Visual Bearings	39.77%	175
	Answered	440
	Skipped	0



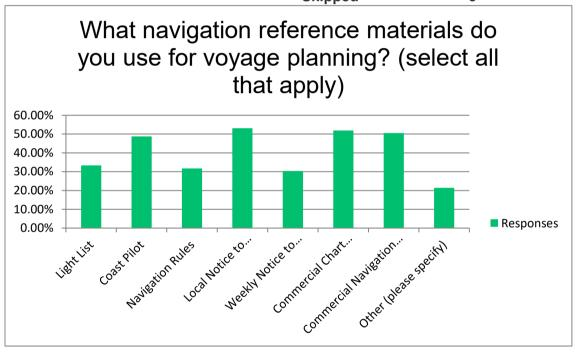
Pacific Seacoast Waterway User Feedback Survey What navigation reference materials do you use onboard when transiting? (select all that apply)

	Skipped	5
	Answered	435
Other (please specify)	18.62%	81
Commercial Navigation Applications	47.13%	205
Commercial Chart Book or Cruising Guide	50.34%	219
Weekly Notice to Mariners (NGA)	30.11%	131
Local Notice to Mariners (USCG)	62.53%	272
Navigation Rules	66.67%	290
Coast Pilot	54.94%	239
Light List	47.36%	206
Answer Choices	Responses	
3 (11 //		



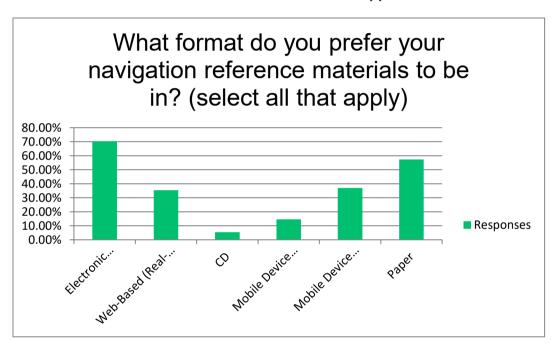
Pacific Seacoast Waterway User Feedback Survey What navigation reference materials do you use for voyage planning? (select all that apply)

Answer Choices	Responses	
Light List	33.33%	145
Coast Pilot	48.74%	212
Navigation Rules	31.72%	138
Local Notice to Mariners (USCG)	53.10%	231
Weekly Notice to Mariners (NGA)	30.34%	132
Commercial Chart Book or Cruising Guide	51.95%	226
Commercial Navigation Applications	50.57%	220
Other (please specify)	21.38%	93
	Answered	435
	Skipped	5



Pacific Seacoast Waterway User Feedback Survey What format do you prefer your navigation reference materials to be in? (select all that apply)

(constraint uppry)		
Answer Choices	Responses	
Electronic (Downloaded prior to getting u/w)	70.32%	308
Web-Based (Real-Time)	35.39%	155
CD	5.48%	24
Mobile Device (SMS/MMS Text)	14.61%	64
Mobile Device Application	36.99%	162
Paper	57.31%	251
	Answered	438
	Skipped	2

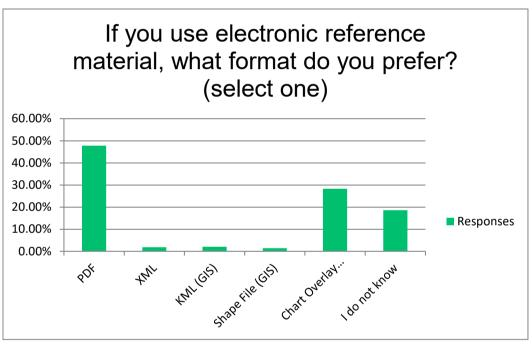


Pacific Seacoast Waterway User Feedback Survey

If you use electronic reference material, what format do you

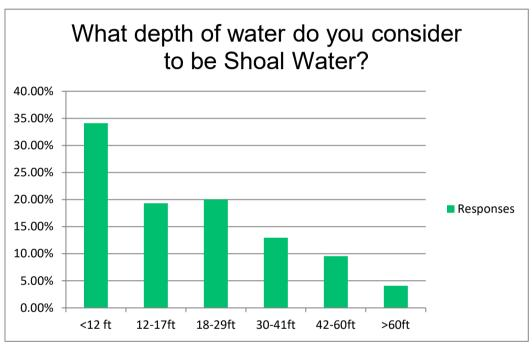
prefer? (select one)

protot i (ootoot ono)		
Answer Choices	Responses	
PDF	47.80%	206
XML	1.86%	8
KML (GIS)	2.09%	9
Shape File (GIS)	1.39%	6
Chart Overlay (ECDIS/ECS)	28.31%	122
I do not know	18.56%	80
	Answered	431
	Skipped	9



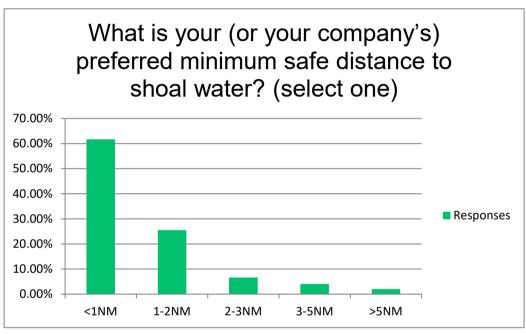
Pacific Seacoast Waterway User Feedback Survey What depth of water do you consider to be Shoal Water?

·		
Answer Choices	Responses	
<12 ft	34.09%	150
12-17ft	19.32%	85
18-29ft	20.00%	88
30-41ft	12.95%	57
42-60ft	9.55%	42
>60ft	4.09%	18
	Answered	440
	Skipped	0



Pacific Seacoast Waterway User Feedback Survey What is your (or your company's) preferred minimum safe distance to shoal water? (select one)

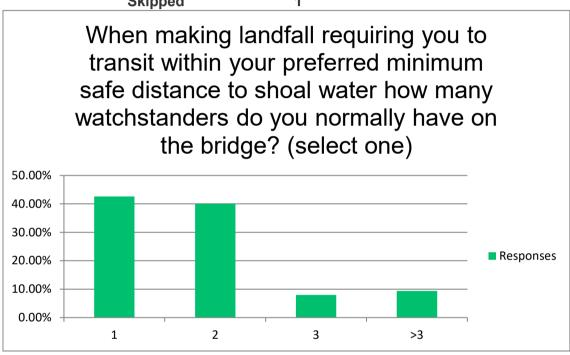
	Skipped	1
	Answered	439
>5NM	2.05%	9
3-5NM	4.10%	18
2-3NM	6.61%	29
1-2NM	25.51%	112
<1NM	61.73%	271
Answer Cho	oices Respon	ses



Pacific Seacoast Waterway User Feedback Survey

When making landfall requiring you to transit within your preferred minimum safe distance to shoal water how many watchstanders do you normally have on the bridge? (select one)

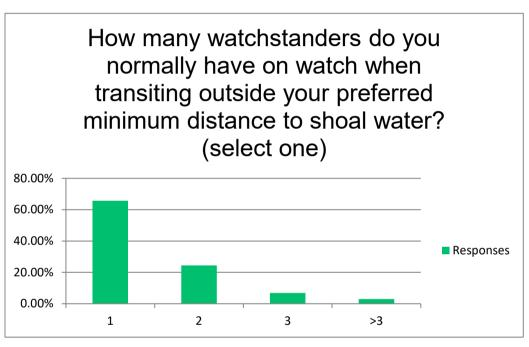
Answer Choices	Responses	
1	42.60%	187
2	40.09%	176
3	7.97%	35
>3	9.34%	41
	Answered	439
	Skipped	1



Pacific Seacoast Waterway User Feedback Survey

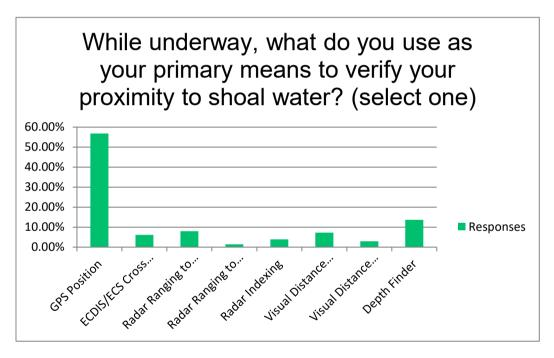
How many watchstanders do you normally have on watch when transiting outside your preferred minimum distance to shoal

Answer Choices	Responses	
1	65.68%	287
2	24.49%	107
3	6.86%	30
>3	2.97%	13
	Answered	437
	Skipped	3



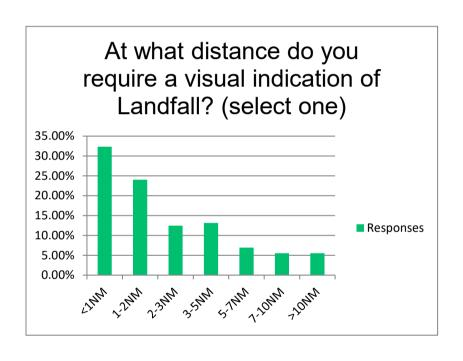
Pacific Seacoast Waterway User Feedback Survey While underway, what do you use as your primary means to verify your proximity to shoal water? (select one)

Response	s
56.82%	250
6.14%	27
7.95%	35
1.36%	6
3.86%	17
7.27%	32
2.95%	13
13.64%	60
Answered	440
Skipped	0
	56.82% 6.14% 7.95% 1.36% 3.86% 7.27% 2.95% 13.64% Answered



Pacific Seacoast Waterway User Feedback Survey At what distance do you require a visual indication of Landfall? (select one)

	Skipped	7	
	Answered	433	
>10NM	5.54%	24	99.99%
7-10NM	5.54%	24	94.45%
5-7NM	6.93%	30	88.91%
3-5NM	13.16%	57	81.98%
2-3NM	12.47%	54	68.82%
1-2NM	24.02%	104	56.35%
<1NM	32.33%	140	32.33%
Answer Choices	Responses		
	,		

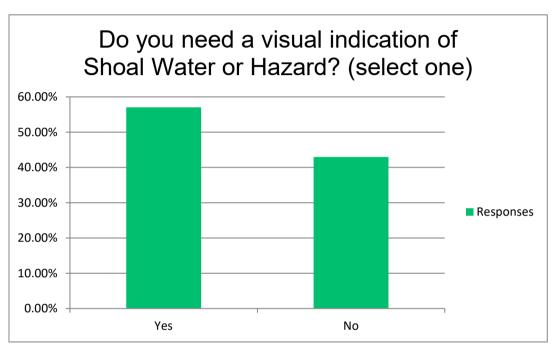


Pacific Seacoast Waterway User Feedback Survey
If you answered >10NM, please explain why, and at
what distance, you require a visual indication of
Landfall at >10NM.

Answered 87 Skipped 353

Pacific Seacoast Waterway User Feedback Survey Do you need a visual indication of Shoal Water or Hazard? (select one)

Answer Choices	Responses	
Yes	57.04%	247
No	42.96%	186
	Answered	433
	Skipped	7

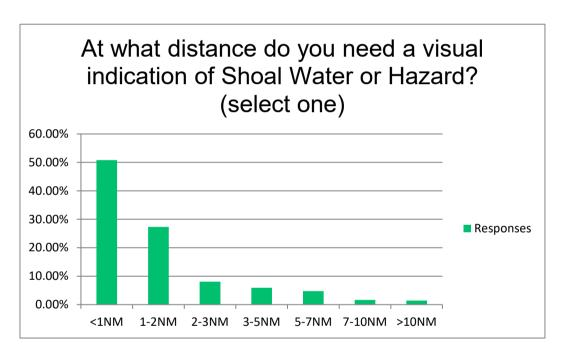


Pacific Seacoast Waterway User Feedback Survey

At what distance do you need a visual indication of Shoal

Water or Hazard? (select one)

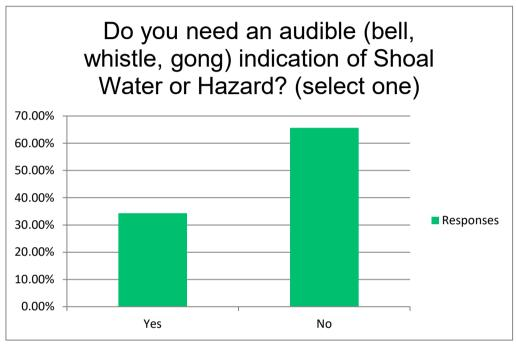
	(55.55.5)	
Answer Choices	Responses	
<1NM	50.83%	214
1-2NM	27.32%	115
2-3NM	8.08%	34
3-5NM	5.94%	25
5-7NM	4.75%	20
7-10NM	1.66%	7
>10NM	1.43%	6
	Answered	421
	Skipped	19



Pacific Seacoast Waterway User Feedback Survey
If you answered >10NM, please explain why, and at what
distance, you require a visual indication of Shoal Water or
Hazard at >10NM.

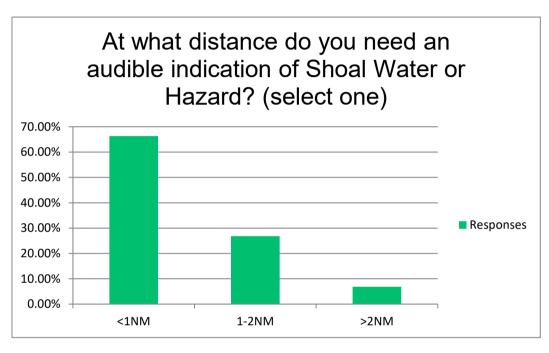
Answered 70 Skipped 370 Pacific Seacoast Waterway User Feedback Survey Do you need an audible (bell, whistle, gong) indication of Shoal Water or Hazard? (select one)

Answer Choices	Responses	
Yes	34.34%	148
No	65.66%	283
	Answered	431
	Skipped	9



Pacific Seacoast Waterway User Feedback Survey At what distance do you need an audible indication of Shoal Water or Hazard? (select one)

Answer Choices	Responses	
<1NM	66.32%	252
1-2NM	26.84%	102
>2NM	6.84%	26
	Answered	380
	Skipped	60

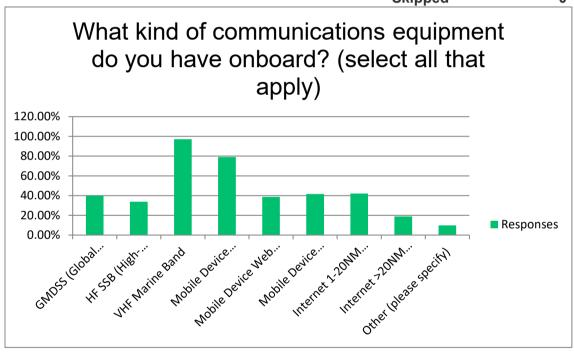


Pacific Seacoast Waterway User Feedback Survey
If you answered >2NM, please explain why, and at
what distance, you require an audio indication of
Shoal Water or Hazard at >2NM.

Answered 74 Skipped 366

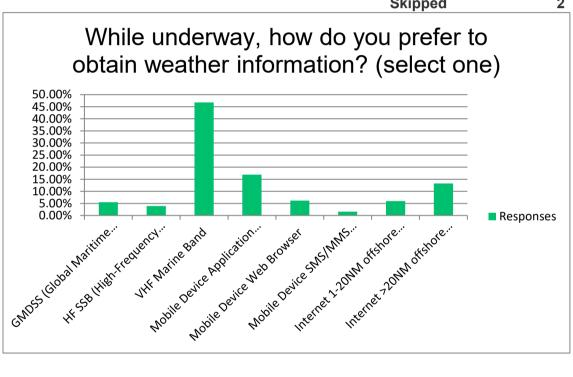
Pacific Seacoast Waterway User Feedback Survey What kind of communications equipment do you have onboard? (select all that apply)

	Skipped	0
	Answered	440
Other (please specify)	9.77%	43
Internet >20NM offshore (Satellite)	18.86%	83
Internet 1-20NM offshore (Cellular)	42.05%	185
Mobile Device SMS/MMS Text	41.59%	183
Mobile Device Web Browser	38.64%	170
Mobile Device Application (i.e. smartphone, tablet)	79.09%	348
VHF Marine Band	97.05%	427
HF SSB (High-Frequency Single Side Band)	33.86%	149
GMDSS (Global Maritime Distress and Safety System)	39.77%	175
Answer Choices	Responses	
11 37		



Pacific Seacoast Waterway User Feedback Survey While underway, how do you prefer to obtain weather information? (select one)

	Skipped	2
. ,	Answered	438
Internet >20NM offshore (Satellite)	13.24%	58
Internet 1-20NM offshore (Cellular)	5.94%	26
Mobile Device SMS/MMS Text	1.60%	7
Mobile Device Web Browser	6.16%	27
Mobile Device Application (i.e. smartphone, tablet)	16.89%	74
VHF Marine Band	46.80%	205
HF SSB (High-Frequency Single Side Band)	3.88%	17
GMDSS (Global Maritime Distress and Safety System)	5.48%	24
Answer Choices	Responses	
(001000)		



Pacific Seacoast Waterway User Feedback Survey concerns regarding Pacific Coast Waterways that you believe will be useful in helping the Coast Guard provide you the desired level of

Answered 155 Skipped 285